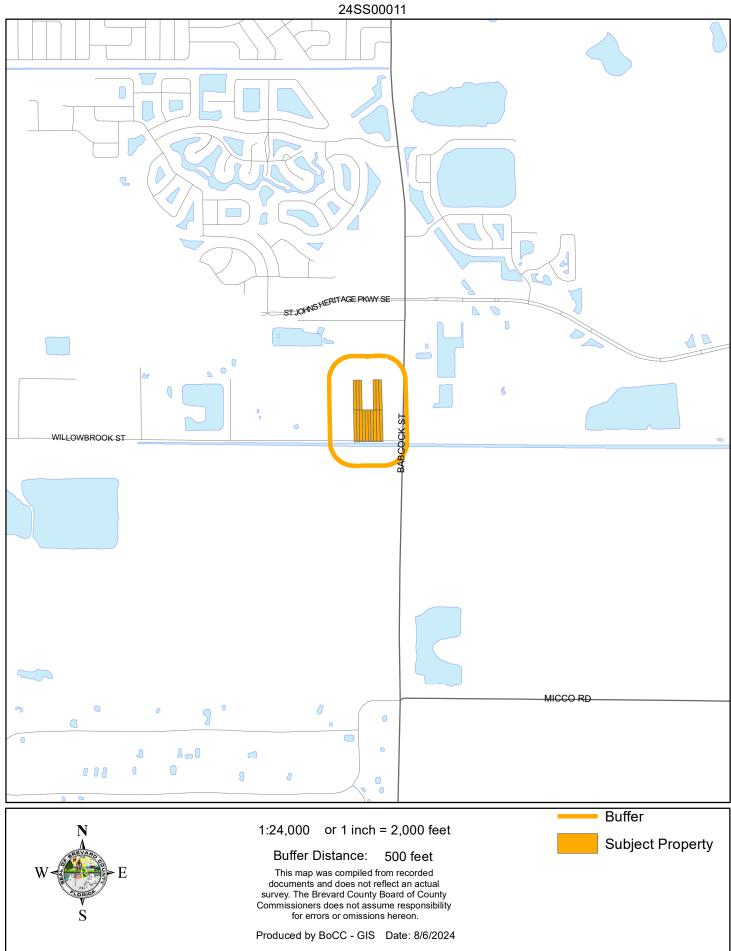
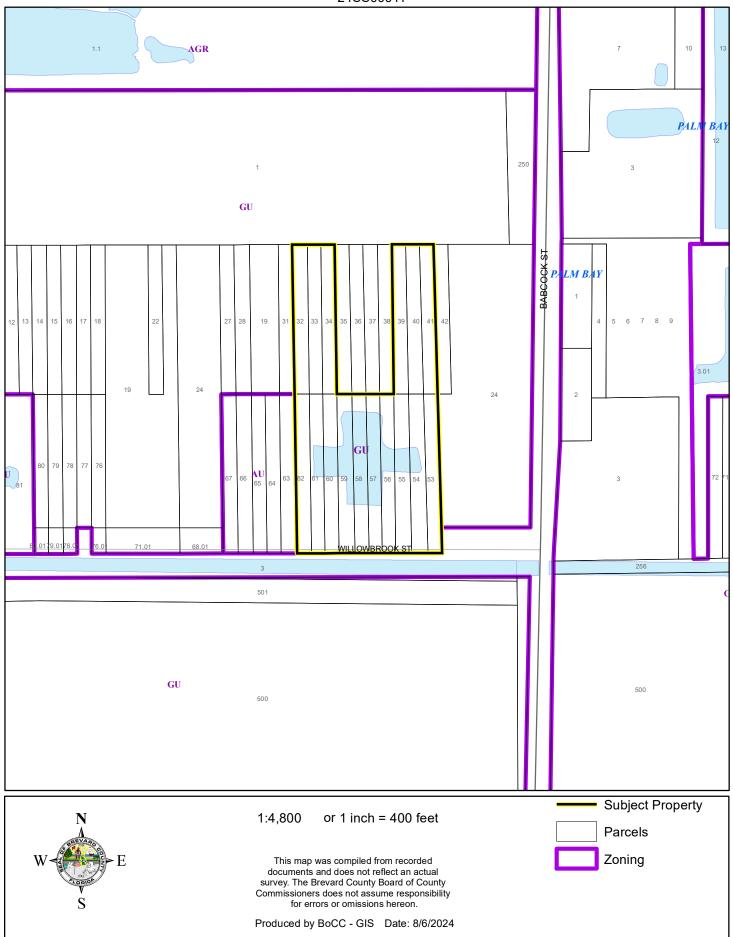
LOCATION MAP



ZONING MAP



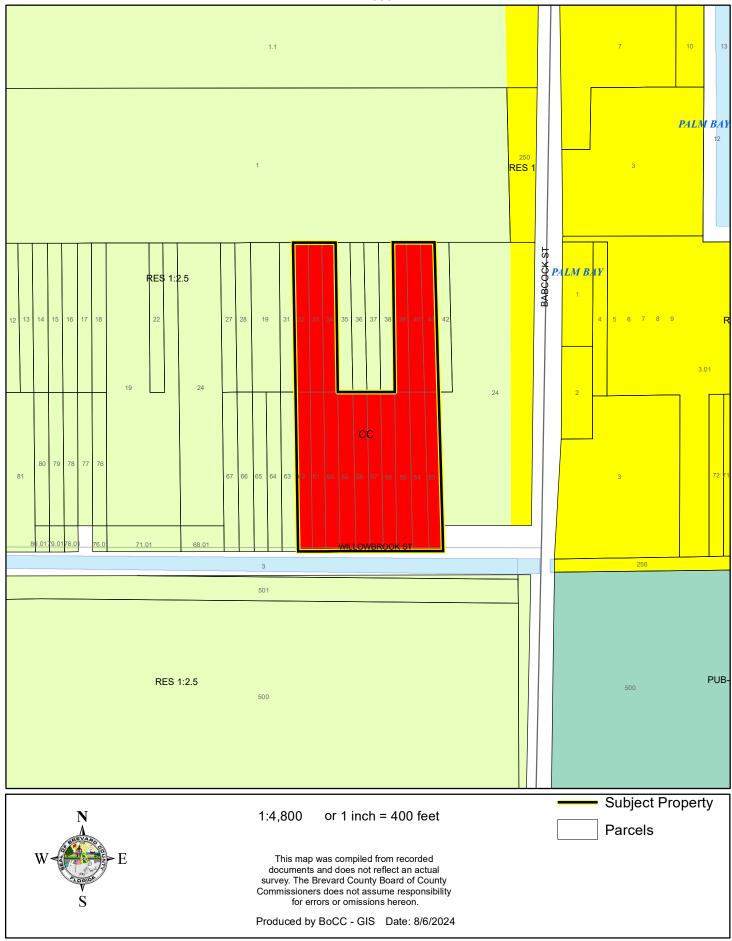


FUTURE LAND USE MAP

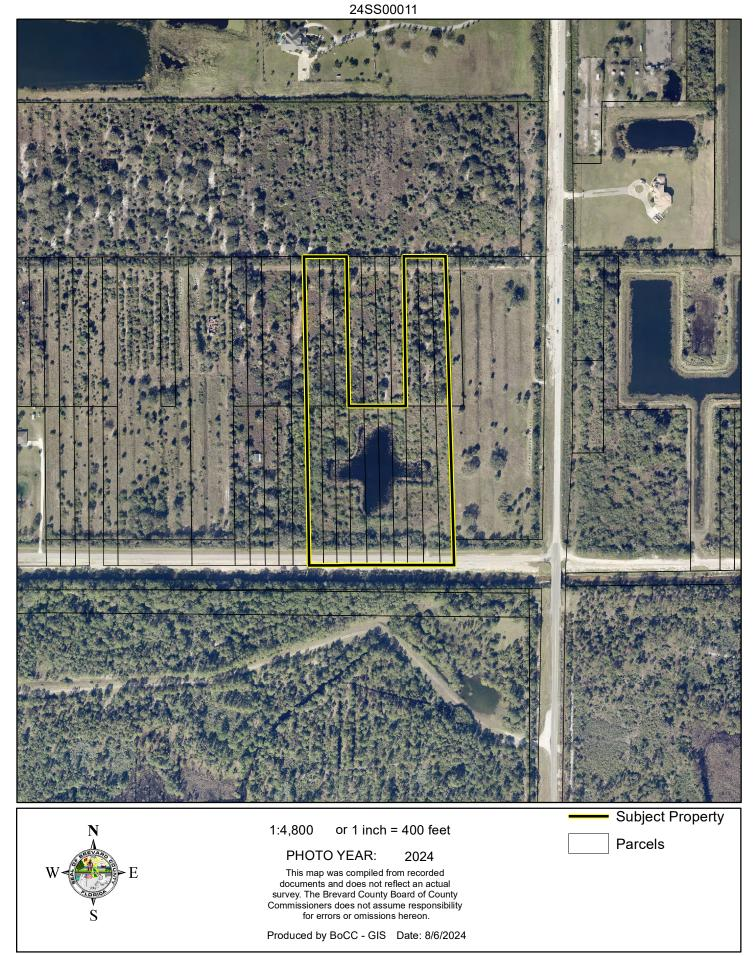


PROPOSED FUTURE LAND USE MAP

JUDITH A BAKER REVOCABLE LIVING TRUST

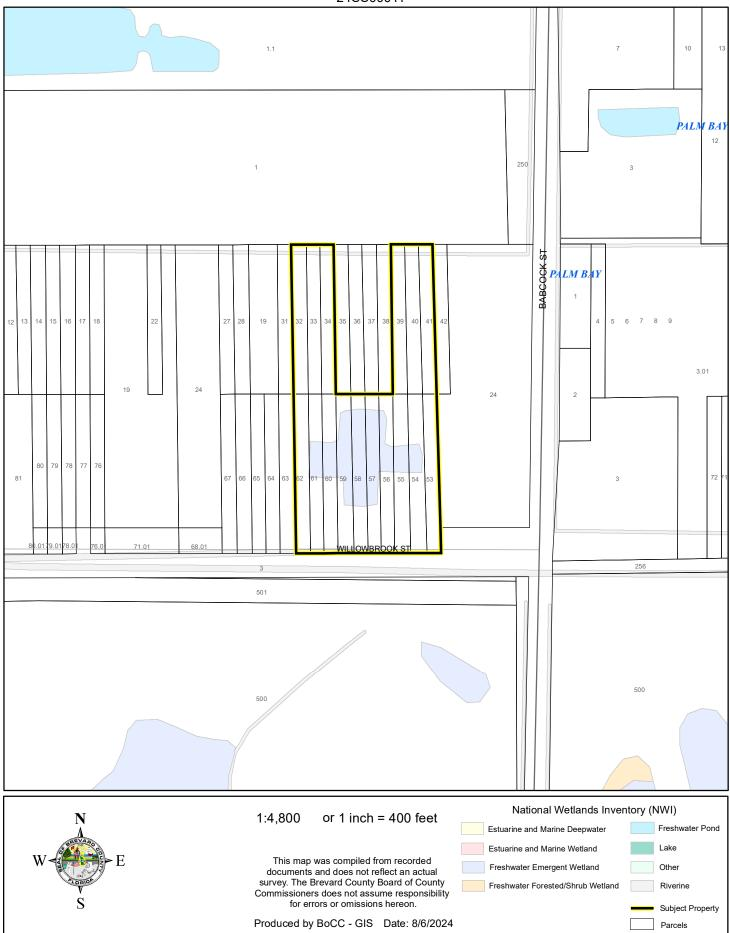


AERIAL MAP



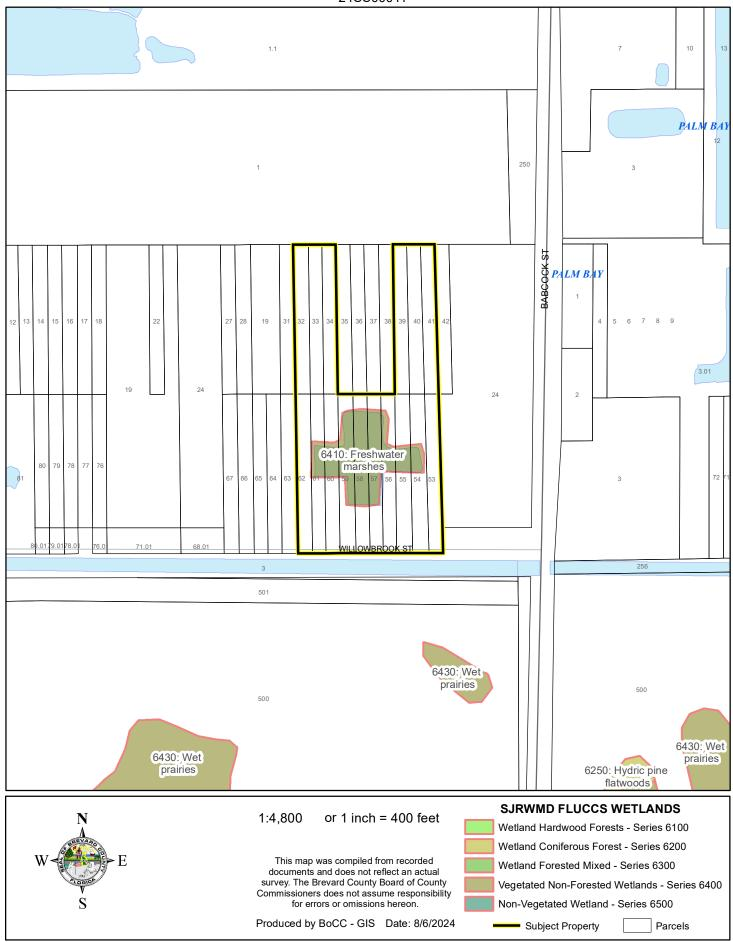
NWI WETLANDS MAP

JUDITH A BAKER REVOCABLE LIVING TRUST

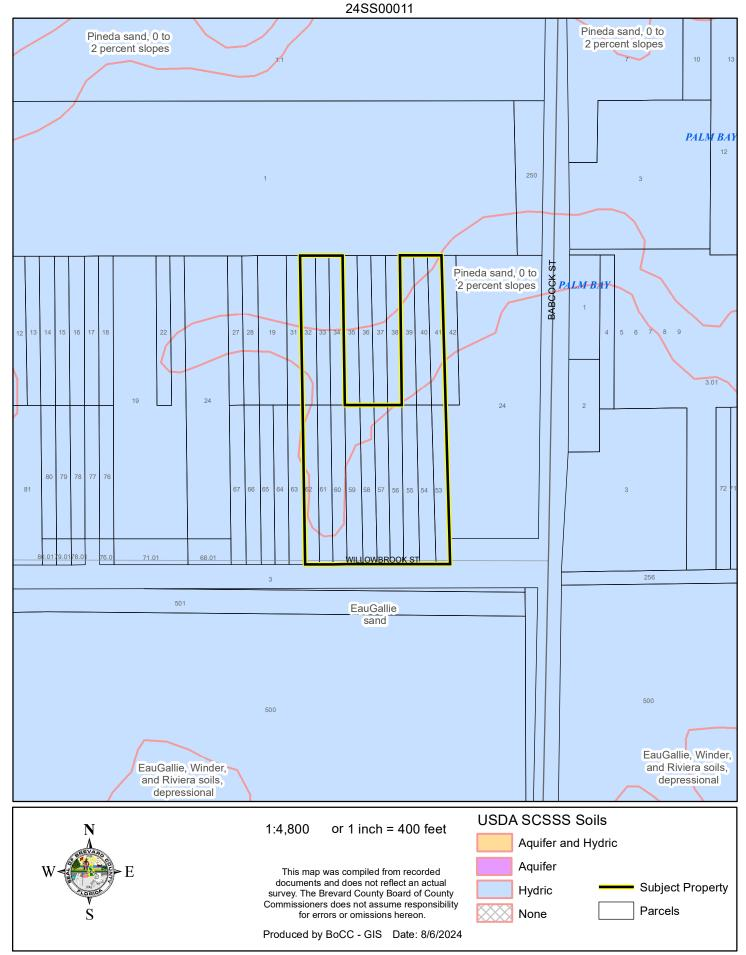


SJRWMD FLUCCS WETLANDS - 6000 Series MAP

JUDITH A BAKER REVOCABLE LIVING TRUST



USDA SCSSS SOILS MAP



FEMA FLOOD ZONES MAP

JUDITH A BAKER REVOCABLE LIVING TRUST



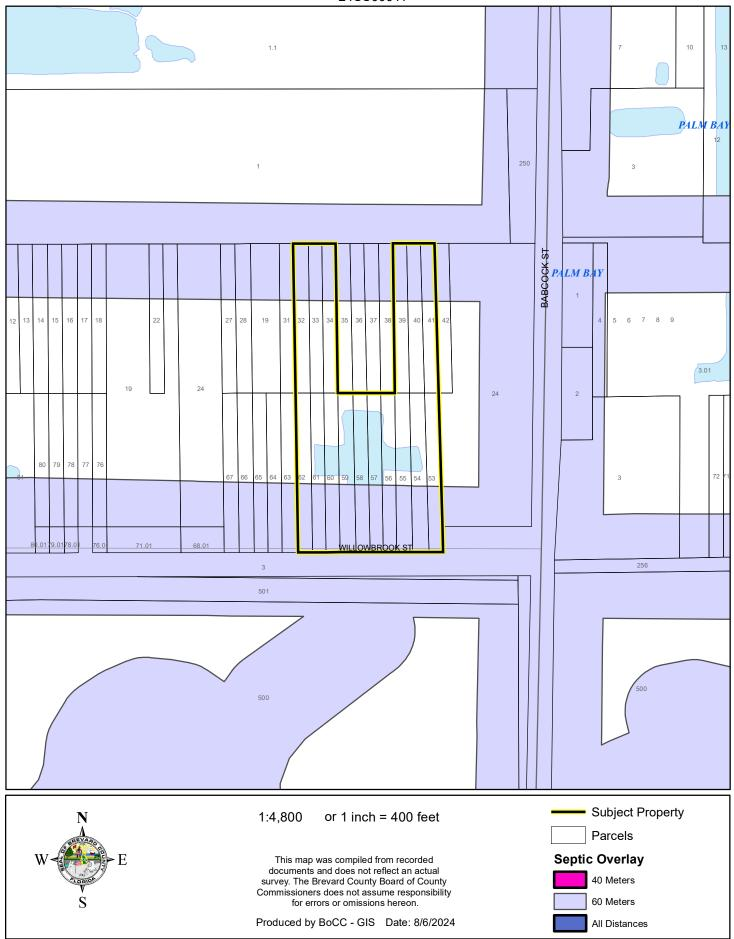
COASTAL HIGH HAZARD AREA MAP

JUDITH A BAKER REVOCABLE LIVING TRUST



INDIAN RIVER LAGOON SEPTIC OVERLAY MAP

JUDITH A BAKER REVOCABLE LIVING TRUST



EAGLE NESTS MAP

JUDITH A BAKER REVOCABLE LIVING TRUST



SCRUB JAY OCCUPANCY MAP

JUDITH A BAKER REVOCABLE LIVING TRUST



SJRWMD FLUCCS UPLAND FORESTS - 4000 Series MAP



